

Upper Los Angeles River and Tributaries Revitalization Plan

Working Group Meeting #12

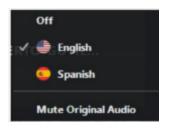
October 17, 2023

Santa Monica Mountains Conservancy https://us02web.zoom.us/j/81159077721 Phone only: 1 (669) 444–9171 Meeting ID: 843 8685 9595



interpretación en español
1. Locate the "Interpretation Icon" at the bottom right of your screen. Localice el "Icono de Interpretación" en la parte inferior derecha de la pantalla.

Instrucciones para tener acceso a la



- 2. Select language preference (English or Spanish) Seleccione su preferencia de idioma (inglés o español)
- 3. Select **"Mute Original Audio"** to avoid hearing feedback or both languages. Seleccione **"Modo Silencio audio original"** para evitar escuchar ambos idiomas.

MEETING AGENDA



- 1. Call to Order.
- 2. Administration of Oath of Office to new members.
- 3. Roll Call.
- 4. Comments from Members of the public on items not on the agenda and public testimony on all agenda items.
- 5. Staff Update.
- 6. Discussion Items.
- 7. Members comments on matters not on the agenda.
- 8. Announcement of future meetings and adjournment.



ITEM 1. CALL TO ORDER





ITEM 2. ADMINISTRATION OF OATH OF OFFICE TO NEW MEMBERS




Oath of Office

For the Office of, Member, Santa Monica Mountains Conservancy Upper Los Angeles River and Tributaries Working Group

I, ______ do solemnly swear (or affirm) that I will support and defend the Constitution of the United States and the Constitution of the State of California against all enemies, foreign and domestic; that I will bear true faith and allegiance to the Constitution of the United States and the Constitution of the State of California; that I take this obligation freely, without any mental reservation or purpose of evasion; and that I will well and faithfully discharge the duties upon which I am about to enter.



ITEM 3. ROLL CALL





ITEM 4. COMMENTS FROM MEMBERS OF THE PUBLIC ON ITEMS NOT ON THE AGENDA AND PUBLIC TESTIMONY ON ALL AGENDA ITEMS

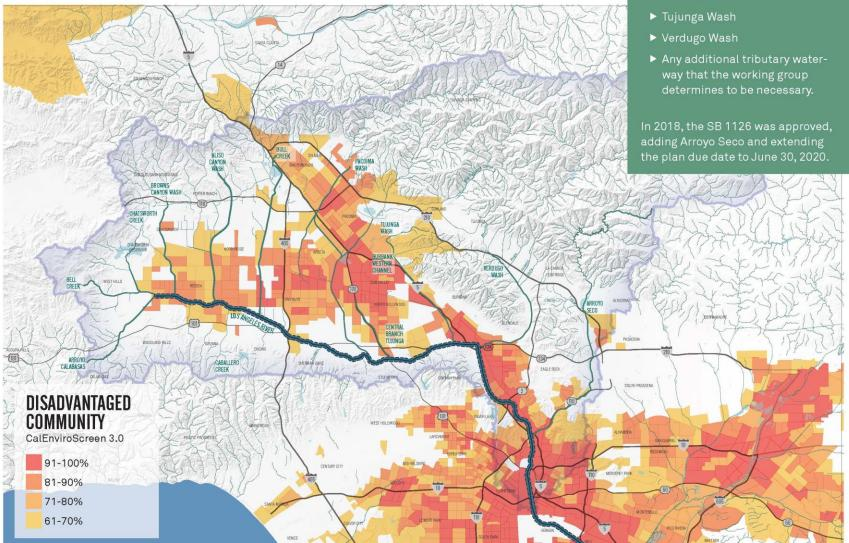




ITEM 5. STAFF UPDATE



TRIBUTARY SELECTION PROCESS



In 2017, the AB 466 was approved, and included:

- ► The Upper Los Angeles River
- ▶ Pacoima Wash





October 10, 2019

Gardens, Los Angeles October 15, 2020

Glendale Adult Recreation Center January 9, 2020

Los Angeles River Center & Gardens, Los Angeles January 9, 2020



July 11, 2019

Kidspace, Pasadena, CA April 4, 2019

Rose Goldwater Community Center, Canoga Park, CA

April 9, 2019

Community Event at the Discovery Cube, Sylmar





Above: Feedback from Phase 2 **Community Meetings**

PLAY YOUR PART IN CREATING HAPPIER, HEALTHIER, GREENER **NEIGHBORHOODS IN YOUR COMMUNITY!**

There are more than 300 proposed opportunities and projects throughout numerous neighborhoods along the Upper LA River and its tributaries (ULART).



THE ULART PLAN **PROPOSE PLACES THAT:**

- ▶ 1.53 million people can easily walk to
- Capture 8,695 acre-feet of stormwater a year
- Plant & nurture 250,000 trees
- Provide OVER 1,000 miles of shaded green streets and trails
- Preserve and enhance over 6.000 acres of urban wildlife ecology



Funded by Partners Con Contraction Contraction 0

Special thanks to the Project Planning Team: MRCA, Tetra Tech, Studio-MLA, and AHBE MIG

WHAT IS THE ULART REVITALIZATION PLAN?

The Upper Los Angeles River and Tributaries (ULART) Revitalization Plan recommends more than 300 proposed opportunities and projects throughout numerous neighborhoods, with a priority on disadvantaged communities along the Aliso Canyon Wash, Pacoima Wash, Tujunga Wash, Burbank Western Channel, Verdugo Wash, Arroyo Seco, and Upper LA River.



REVITALIZATION PLAN MISSION STATEMENT

The mission of the ULART Revitalization Plan is to develop prioritized opportunities with the following components:









ALIGNMENT WITH



NATURE BASED AND WATERSHED MANAGEMENT REDUCTION AND MANAGEMENT OF EXISTING FLOOD RISKS TO COMMUNITIES

ALIGNMENT WITH COMMUNITY NEEDS AND FEEDBACK



AND EDUCATION

MULTIPLE BENEFITS FUNDING SOURCES

RECONCILIATION WITH PREVIOUS EFFORTS

THESE PROJECTS WILL ONLY HAPPEN IF YOU GET INVOLVED!

Sign up for our email list

Learn more about the ULART Plan

Visit upperlariver.org

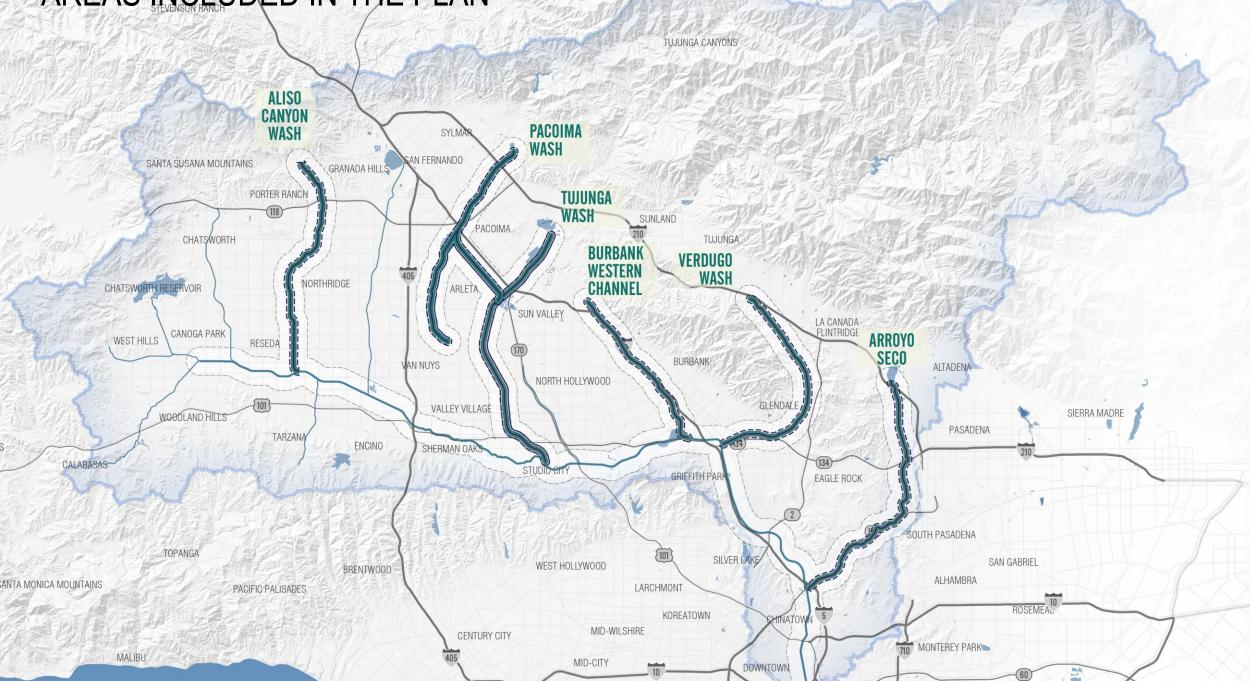
Click "View Plan" - Explore Chapter 3 2 Get information about upcoming meetings and events, join and play your part!

upperlariver.org



- Get news and updates via our project partner MRCA's social media:
- f @LAMountains
- @mrcaparks
- Mmrcaparks

AREAS INCLUDED IN THE PLAN



CHAPTER 3: REVITALIZATION PLAN // TRIBUTARY PROFILE



ALISO - Wilbur Debris Basin



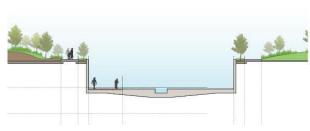
ALISO - Southern Aliso Green Network



PACOIMA - Pacoima Junction



TUJUNGA - Hansen Dam Lake



TUJUNGA - Tujunga Wash Greenway Extension



TUJUNGA - Hansen Dam Spreading Grounds



BURBANK - Multi-Use Green System



VERDUGO - San Rafael Ecological Connection



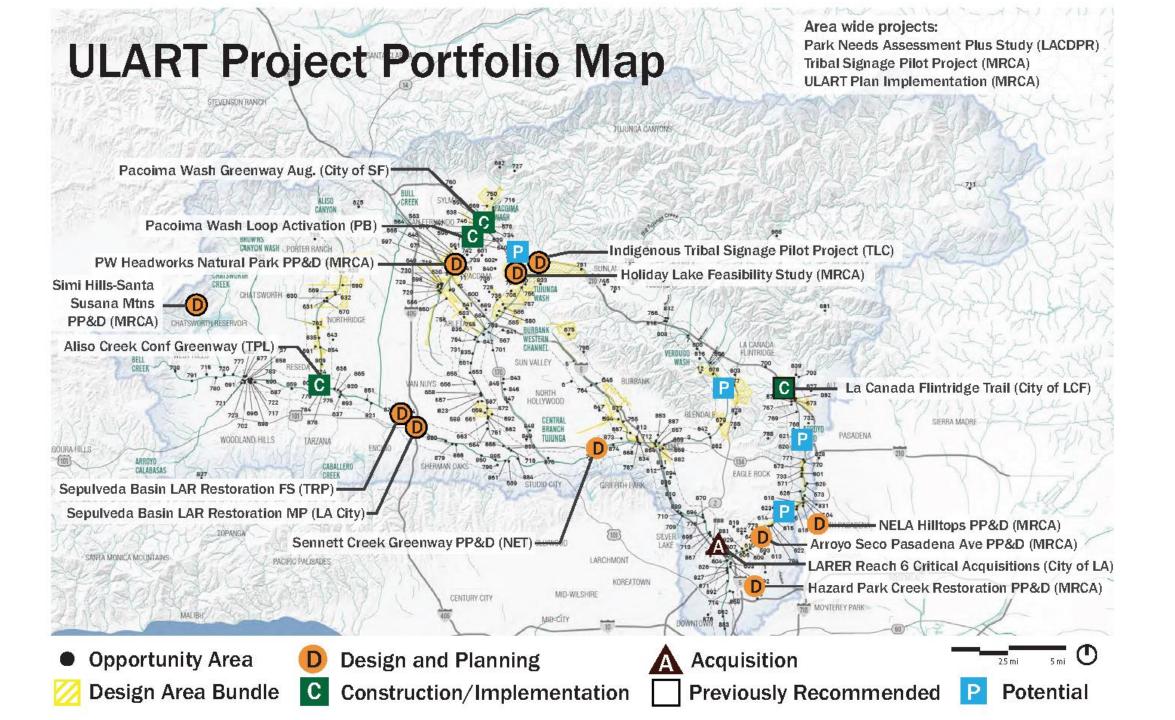
ARROYO SECO - Lower Arroyo Park



ARROYO SECO - Heritage Square

LA RIVER - Sepulveda Basin







ITEM 6. DISCUSSION ITEMS





ITEM 6(a). APPROVAL OF MINUTES





ITEM 6(b). Updates on the Upper Los Angeles River and Tributaries Revitalization Plan Implementation Projects.





ITEM 7. COMMITTEE MEMBER COMMENTS ON MATTERS NOT ON THE AGENDA





ITEM 8. ANNOUNCEMENT OF FUTURE MEETINGS AND ADJOURNMENT





Contact Information

Santa Monica Mountains Conservancy, Board Secretary

- Tel. No. (310) 589-3200, Extension 118
- Email: river@smmc.ca.gov

Mountains Recreation and Conservation Authority Brian Baldauf, Deputy Executive Officer

Email: brian.baldauf@mrca.ca.gov

• Tel. No. (323) 221-9944, Extension 190

Jessica Medina, Project Manager

- Email: jessica.medina@mrca.ca.gov
- Tel. No. (323) 221-9944, Extension 205